

Description

**Land off Borrowdale Drive, Borrowdale Drive, Brierfield**

Scale  
1 : 2,500

Ref No.  
**P106**

Drawn By  
J.B.

Date  
24th October 2016

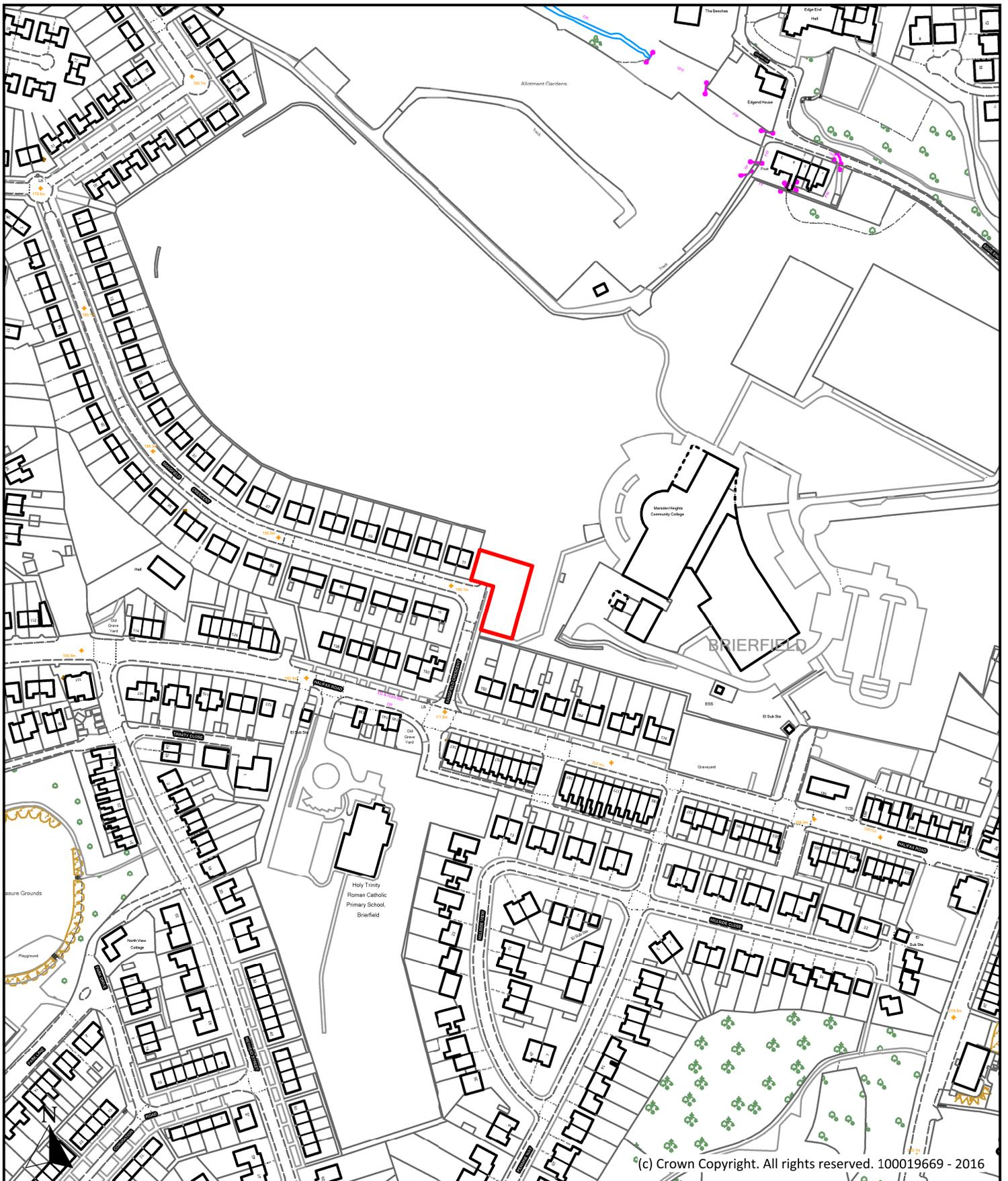
Historic Ref  
S214



Planning, Building Control  
& Licensing

Town Hall, Market Street,  
Nelson, Lancashire, BB9 7LG

Tel: 01282 661330



Description

**Land adjacent to 71 Mansfield Crescent, Mansfield Crescent, Brierfield**

Scale  
1 : 2,500

Ref No.  
**P107**

Drawn By  
J.B.

Date  
24th October 2016

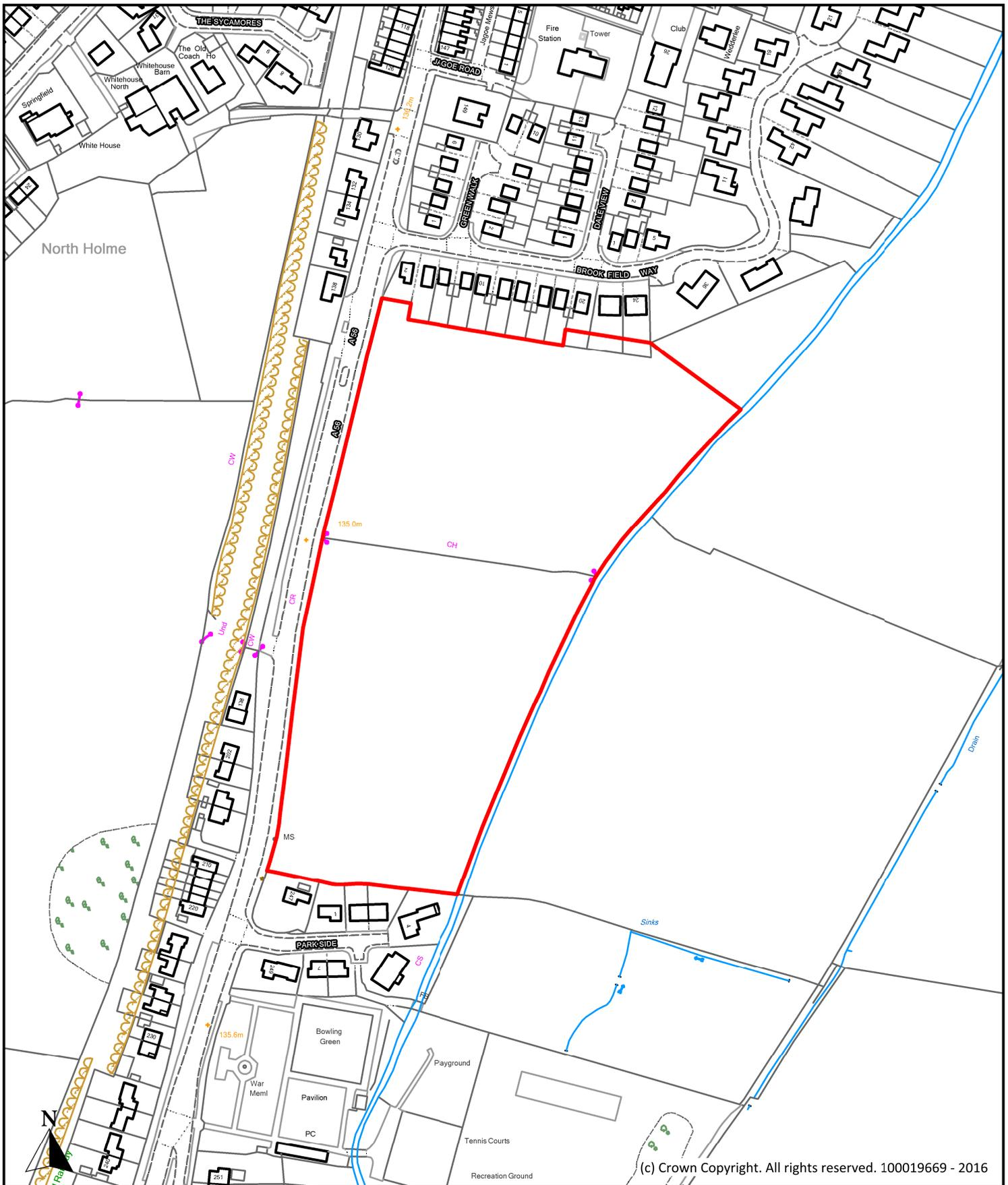
Historic Ref  
S218



**Planning, Building Control  
& Licensing**

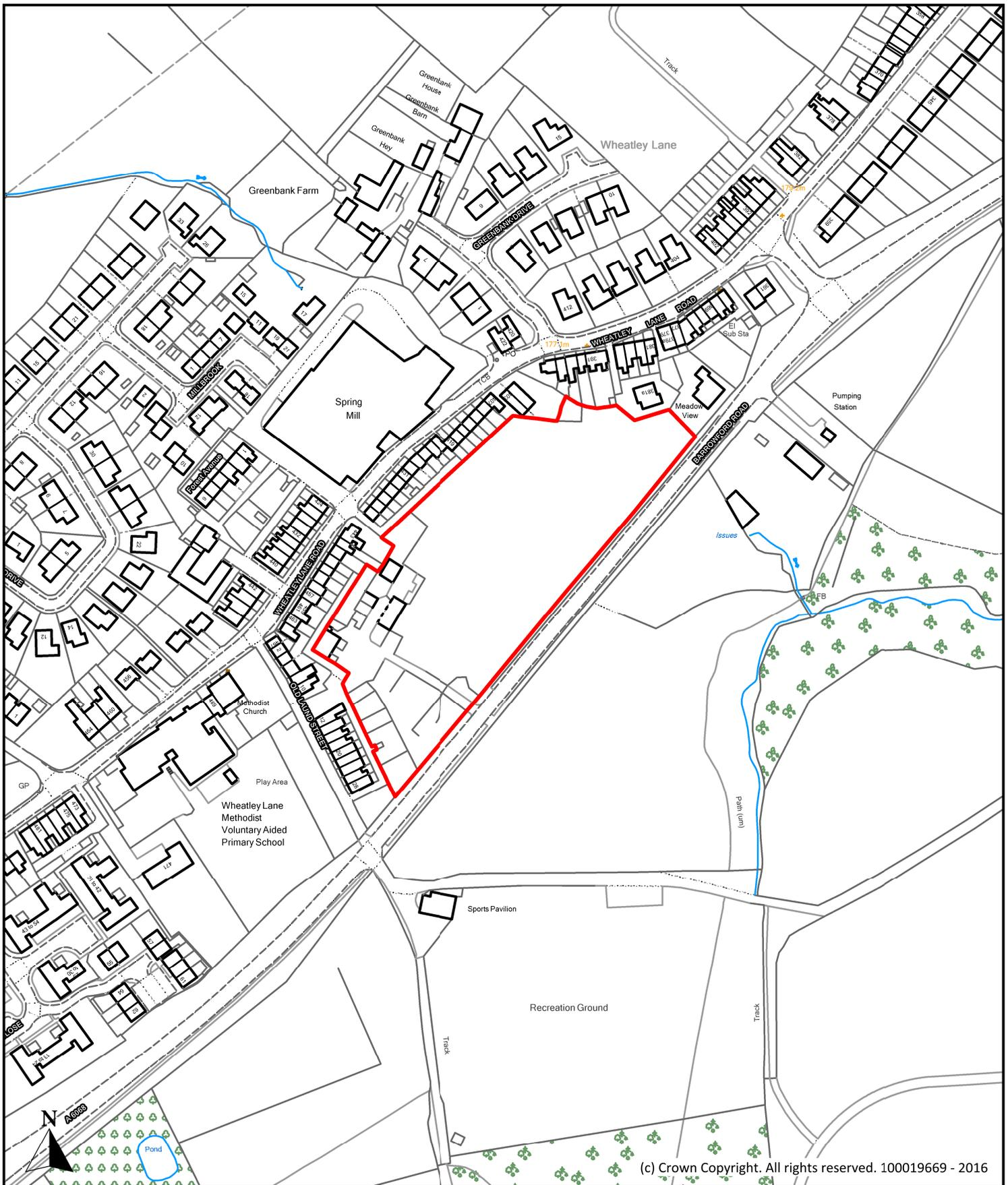
Town Hall, Market Street,  
Nelson, Lancashire, BB9 7LG

Tel: 01282 661330



(c) Crown Copyright. All rights reserved. 100019669 - 2016

Description <b>Land South of Brookfield Way, Colne Road, Earby</b>			 <b>Planning, Building Control &amp; Licensing</b> Town Hall, Market Street, Nelson, Lancashire, BB9 7LG Tel: 01282 661330	
Scale	1 : 2,500	Ref No.		<b>P108</b>
Drawn By	Date	Historic Ref		
J.B.	24th October 2016	S219		



Description

**Part Grains Barn Farm, Barrowford Road, Fence**

Scale  
1 : 2,500

Ref No.  
**P109**

Drawn By  
J.B.

Date  
24th October 2016

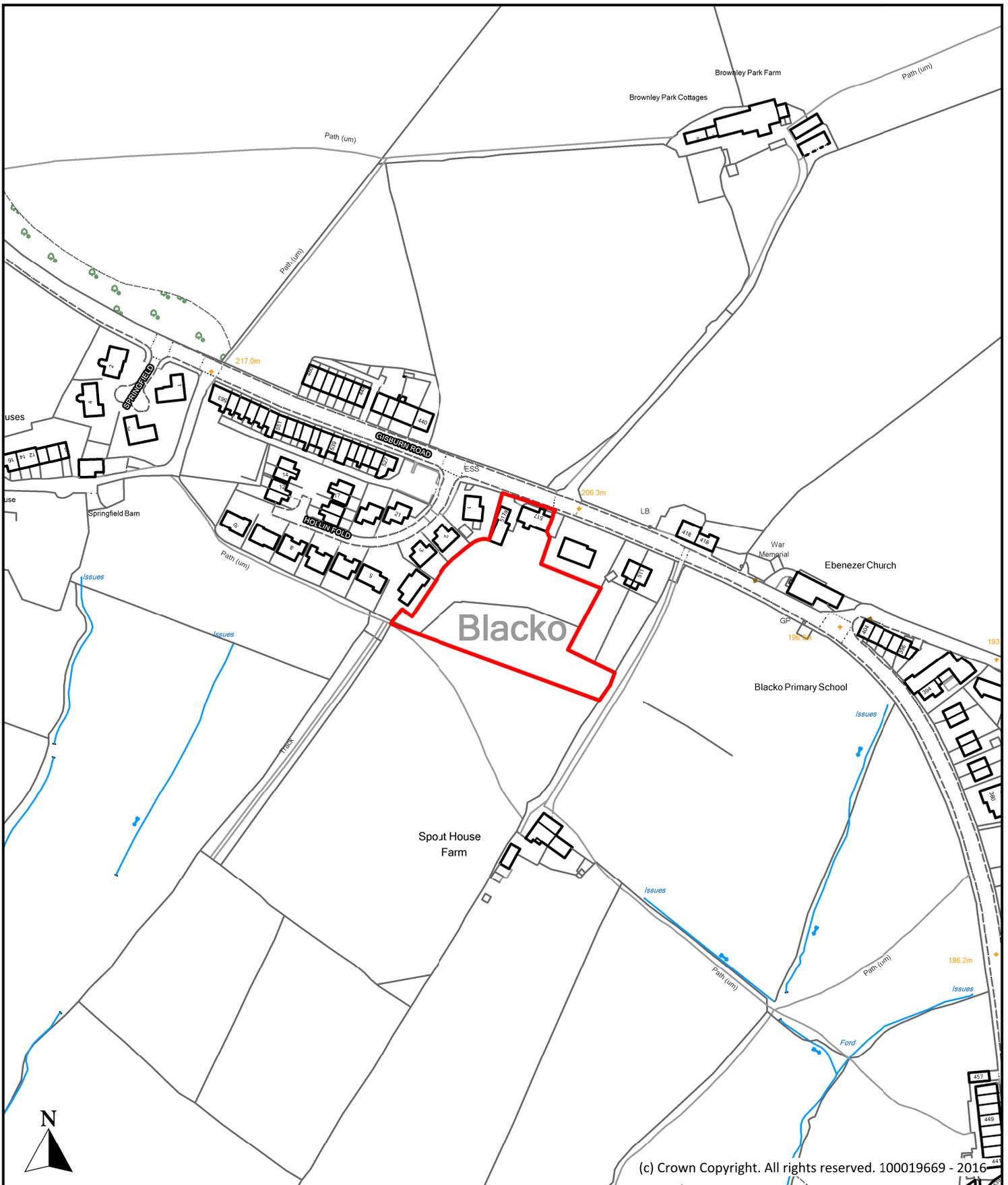
Historic Ref  
S221



**Planning, Building Control  
& Licensing**

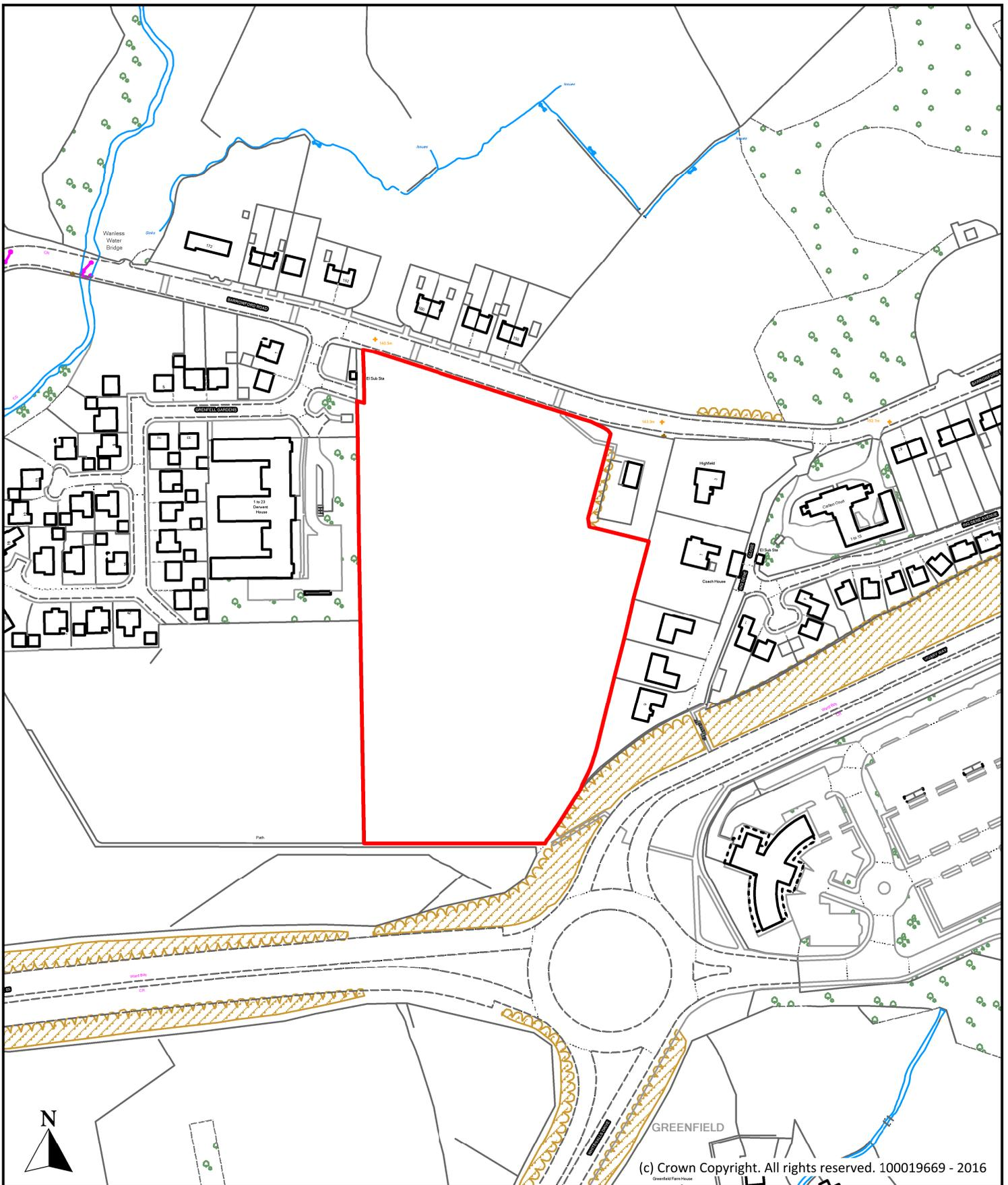
Town Hall, Market Street,  
Nelson, Lancashire, BB9 7LG

Tel: 01282 661330



(c) Crown Copyright. All rights reserved. 100019669 - 2016

Description <b>Land at Hollin Hall Farm, Gisburn Road, Blacko</b>			 Planning, Building Control & Licensing Town Hall, Market Street, Nelson, Lancashire, BB9 7LG Tel: 01282 661330
Scale 1 : 2,500	Ref No. <b>P110</b>		
Drawn By J.B.	Date 24th October 2016	Historic Ref S224	



(c) Crown Copyright. All rights reserved. 100019669 - 2016

Description

**Sports Field adjacent to former Nelson and Colne College,  
Barrowford Road, Colne**

Scale  
1 : 2,500

Ref No.  
**P111**

Drawn By  
J.B.

Date  
24th October 2016

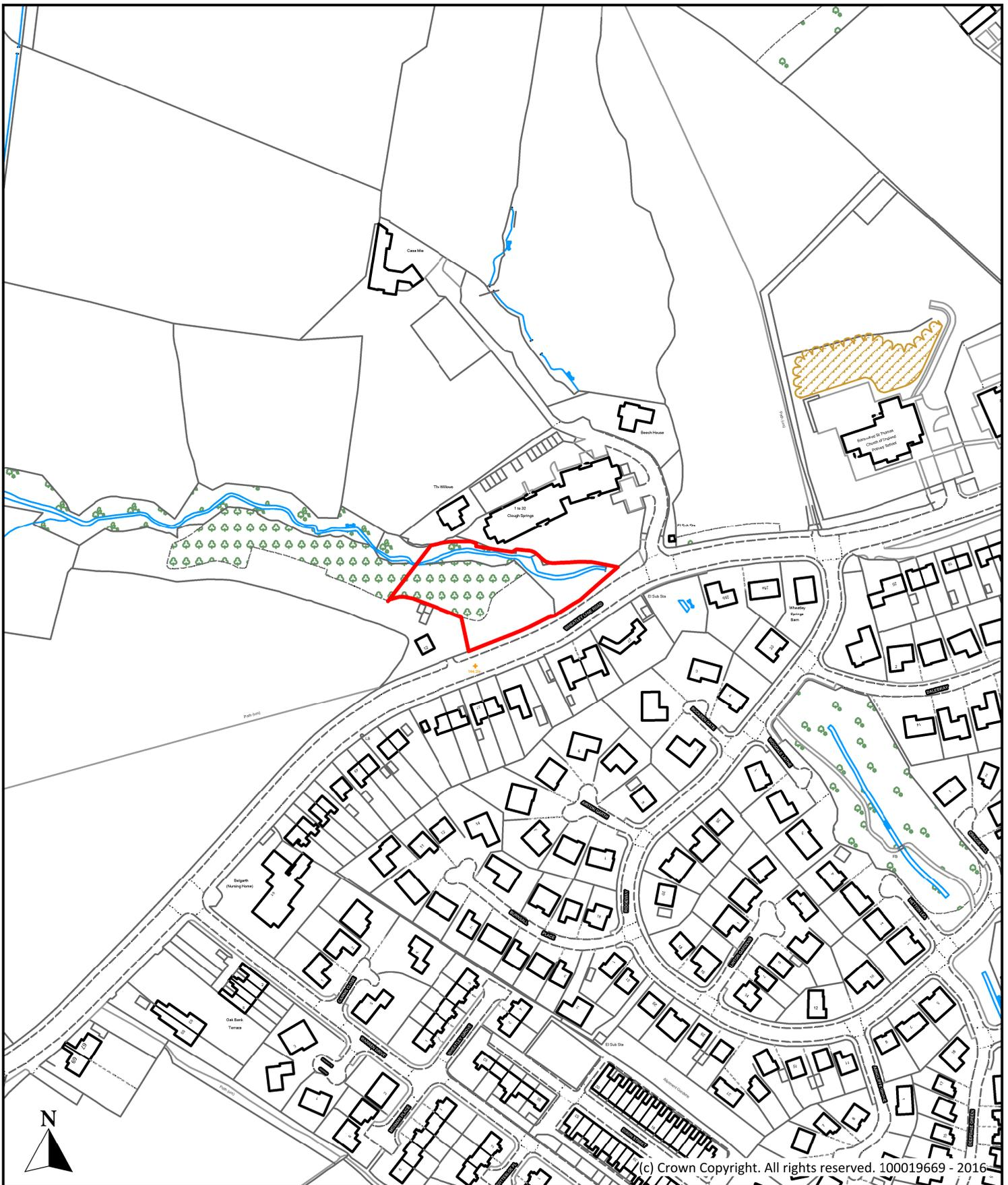
Historic Ref  
S241



**Planning, Building Control  
& Licensing**

Town Hall, Market Street,  
Nelson, Lancashire, BB9 7LG

Tel: 01282 661330



Description

**Land adjacent to 12 Wheatley Lane Road, Wheatley Lane Road, Barrowford**

Scale  
1 : 2,500

Ref No.  
**P112**

Drawn By  
J.B.

Date  
24th October 2016

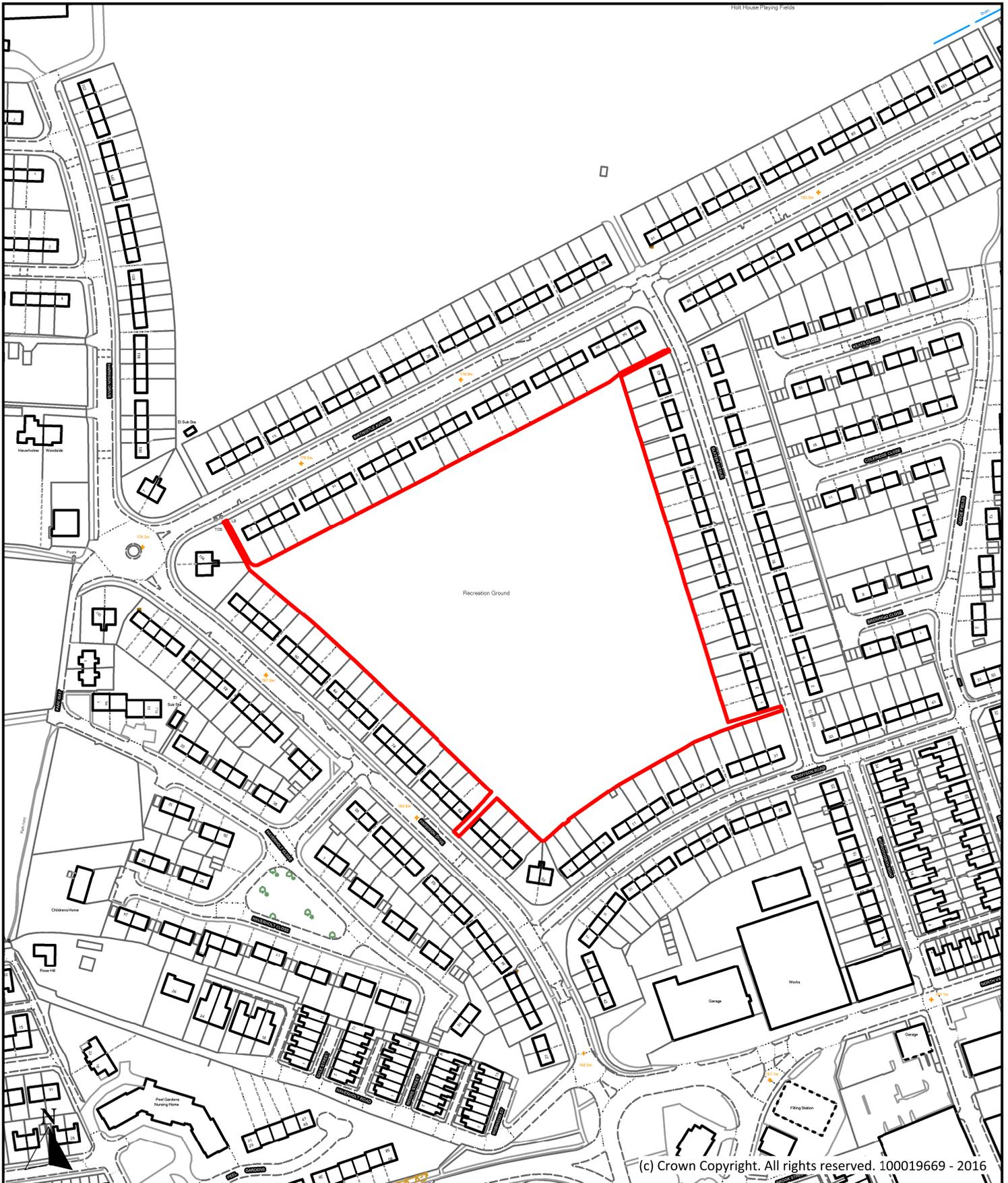
Historic Ref  
S242



Planning, Building Control  
& Licensing

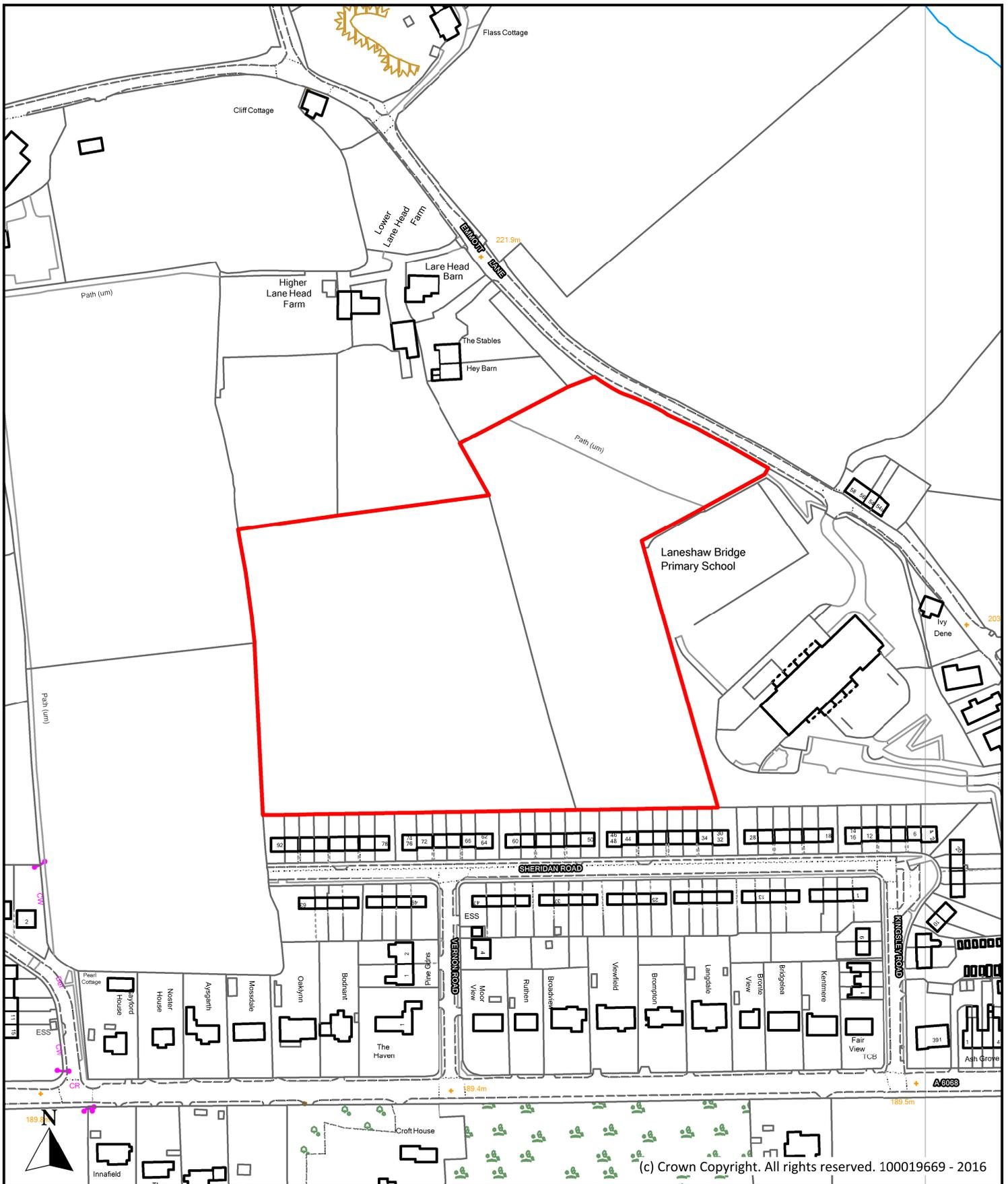
Town Hall, Market Street,  
Nelson, Lancashire, BB9 7LG

Tel: 01282 661330



(c) Crown Copyright. All rights reserved. 100019669 - 2016

Description <b>Harrison Drive Recreation Ground, Harrison Drive, Colne</b>			 <p>                     Planning, Building Control                      &amp; Licensing                      Town Hall, Market Street,                      Nelson, Lancashire, BB9 7LG                      Tel: 01282 661330                 </p>
Scale 1 : 2,500	Ref No. <b>P113</b>		
Drawn By J.B.	Date 24th October 2016	Historic Ref S244	



Description

**Land North of Sheridan Road, Emmott Lane, Laneshawbridge**

Scale  
1 : 2,500

Ref No.  
**P114**

Drawn By  
J.B.

Date  
24th October 2016

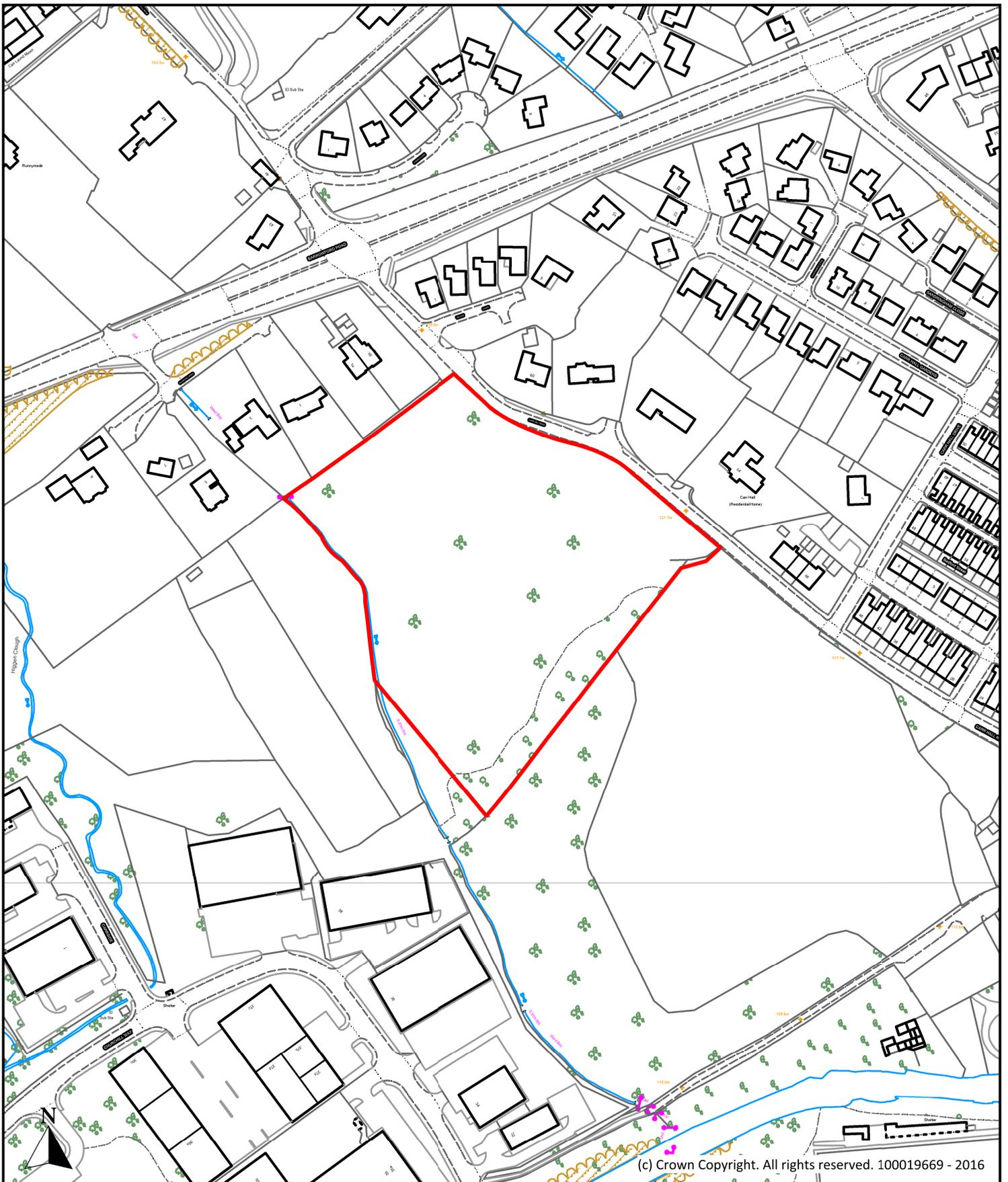
Historic Ref  
S245



Planning, Building Control  
& Licensing

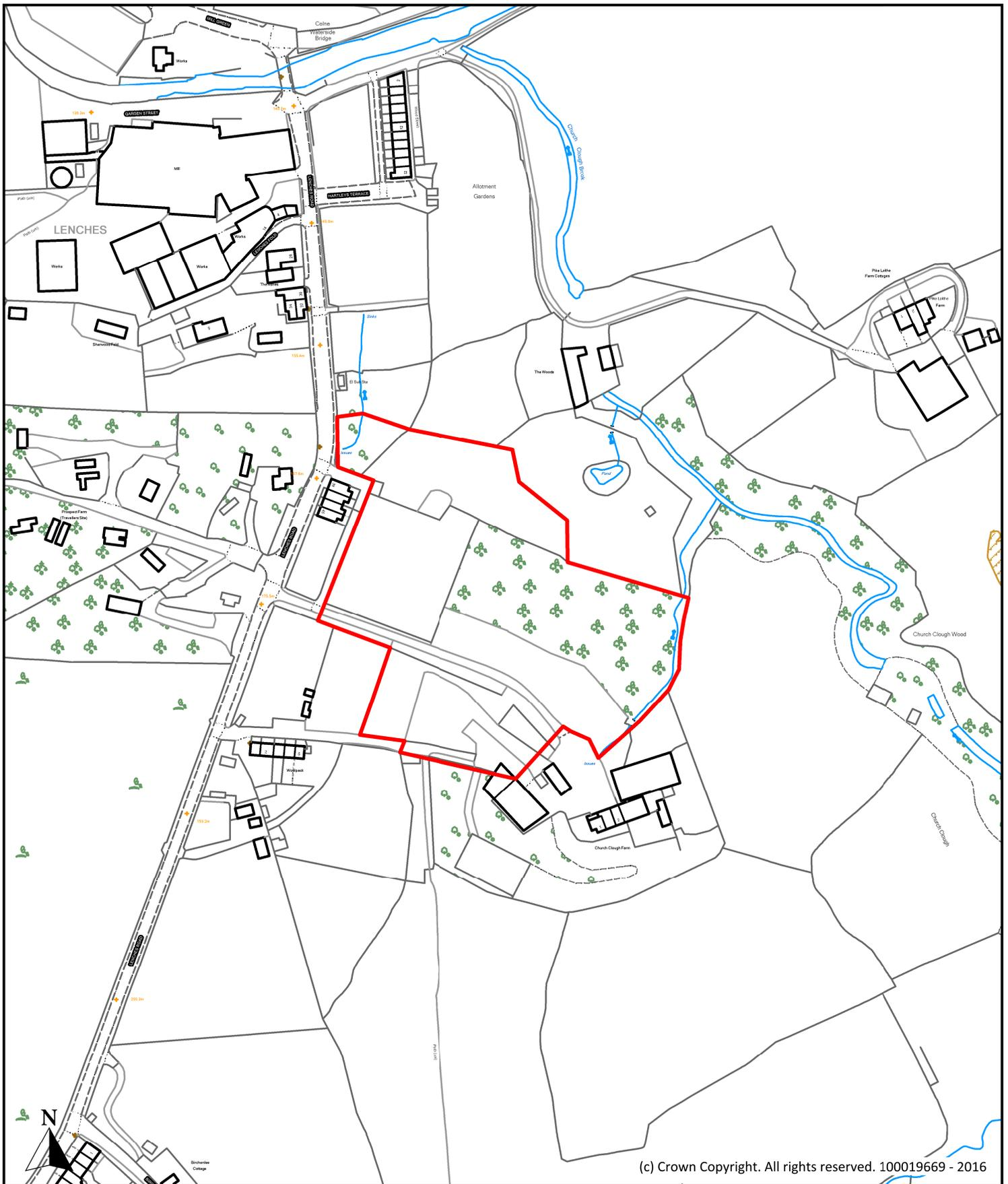
Town Hall, Market Street,  
Nelson, Lancashire, BB9 7LG

Tel: 01282 661330



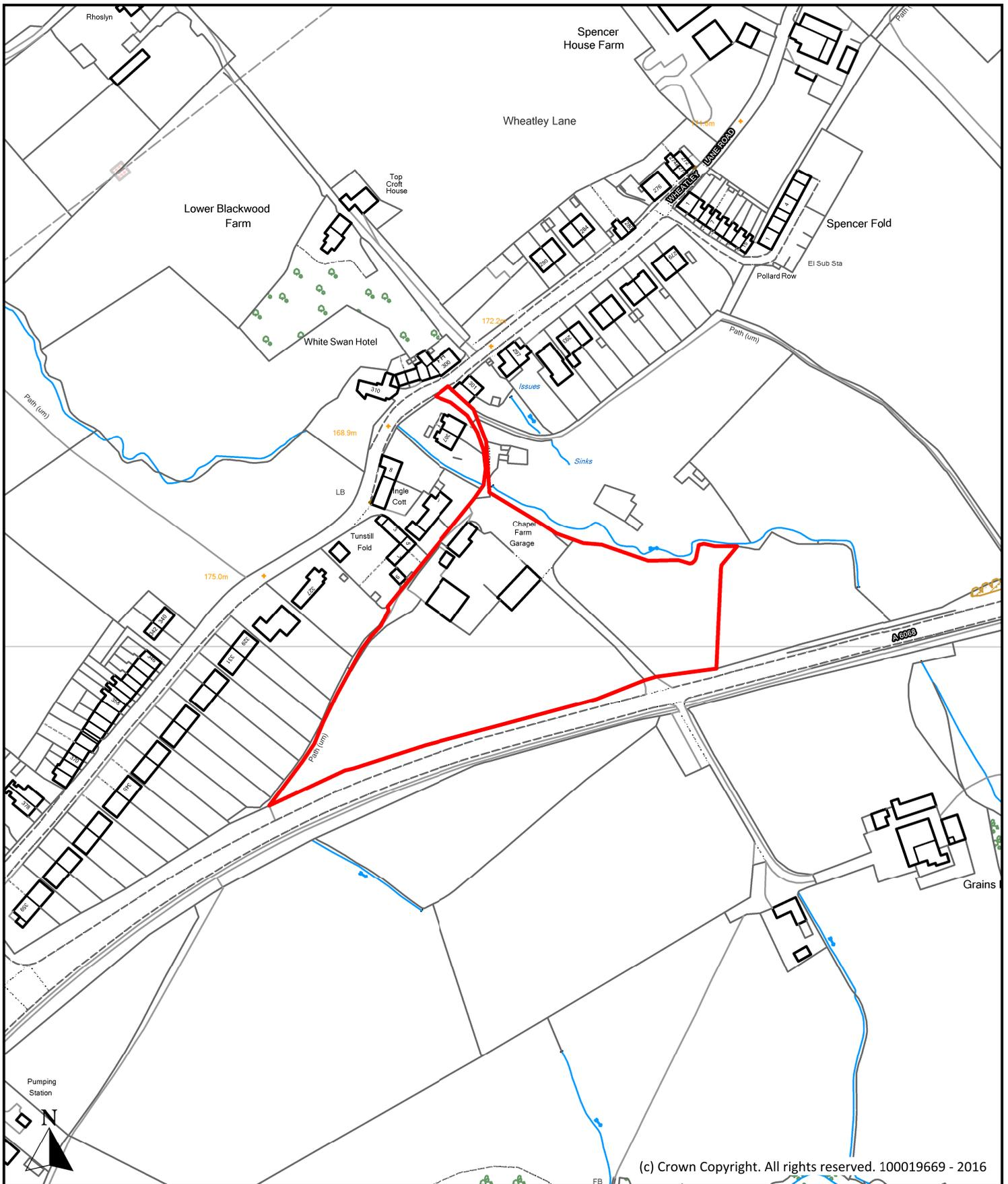
(c) Crown Copyright. All rights reserved. 100019669 - 2016

Description <b>Land off Carr Hall Road, Carr Hall Road, Barrowford</b>			 Planning, Building Control & Licensing Town Hall, Market Street, Nelson, Lancashire, BB9 7LG Tel: 01282 661330
Scale 1 : 2,500	Ref No. <b>P115</b>		
Drawn By J.B.	Date 24th October 2016	Historic Ref S249	



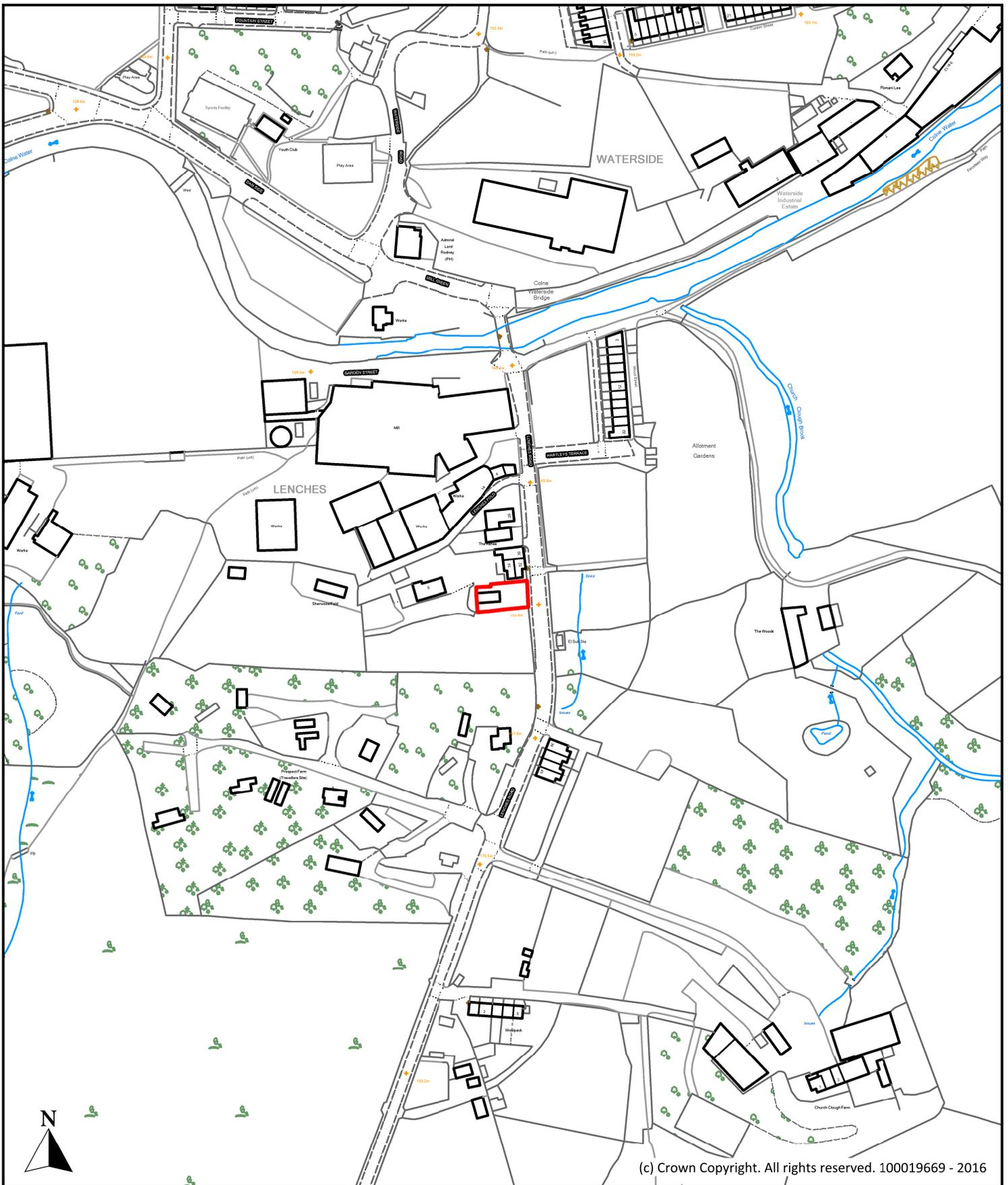
(c) Crown Copyright. All rights reserved. 100019669 - 2016

Description <b>Land at Church Clough Farm, Lenches Road, Colne</b>			 <b>Planning, Building Control &amp; Licensing</b> Town Hall, Market Street, Nelson, Lancashire, BB9 7LG Tel: 01282 661330
Scale	1 : 2,500	Ref No. <b>P116</b>	
Drawn By	Date	Historic Ref	
J.B.	24th October 2016	S250	



(c) Crown Copyright. All rights reserved. 100019669 - 2016

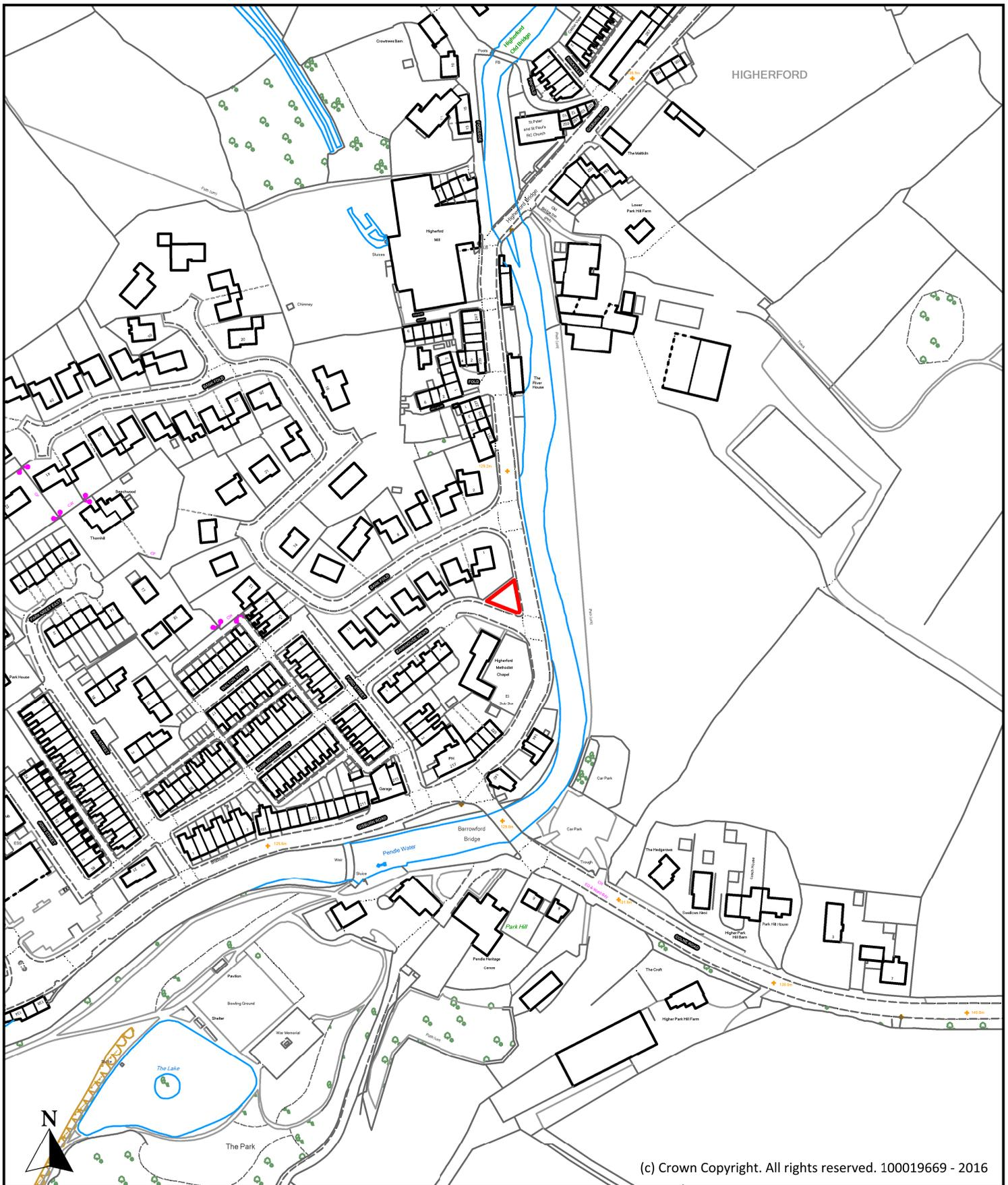
Description <b>Land at Chapel Farm, Barrowford Road, Fence</b>			 <b>Planning, Building Control &amp; Licensing</b> Town Hall, Market Street, Nelson, Lancashire, BB9 7LG Tel: 01282 661330	
Scale	1 : 2,500	Ref No.		<b>P117</b>
Drawn By	J.B.	Date		24th October 2016
		Historic Ref		S251



(c) Crown Copyright. All rights reserved. 100019669 - 2016

Description		
<b>Land adjacent to 34 Lenches Road, Lenches Road, Colne</b>		
Scale	1 : 2,500	Ref No.
		<b>P118</b>
Drawn By	Date	Historic Ref
J.B.	24th October 2016	S252


  
**Planning, Building Control  
& Licensing**
  
 Town Hall, Market Street,  
 Nelson, Lancashire, BB9 7LG
   
 Tel: 01282 661330



Description

**Land to rear of 1 Bankfold, Bankfold, Barrowford**

Scale  
1 : 2,500

Ref No.  
**P119**

Drawn By  
J.B.

Date  
24th October 2016

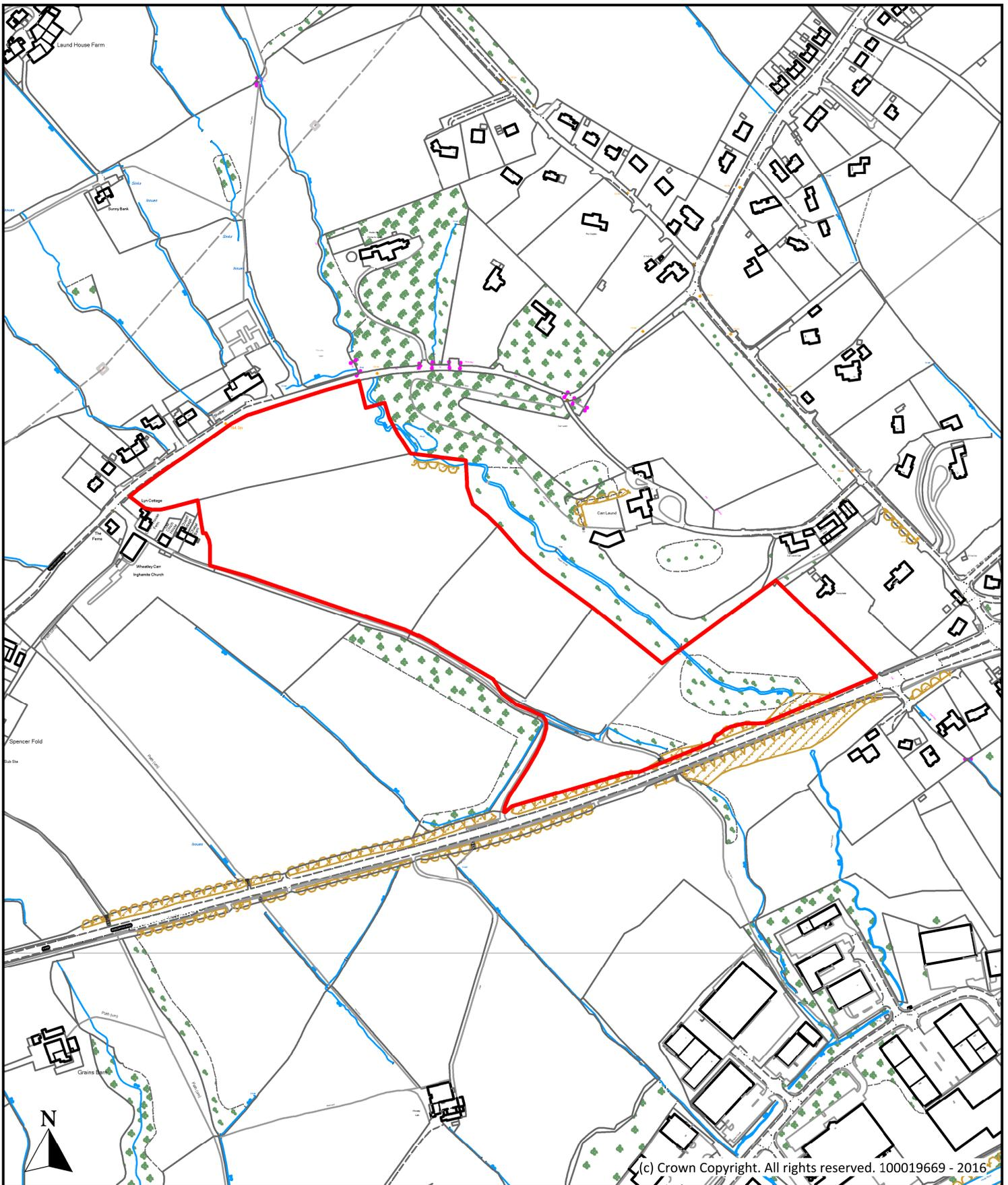
Historic Ref  
S253



**Planning, Building Control  
& Licensing**

Town Hall, Market Street,  
Nelson, Lancashire, BB9 7LG

Tel: 01282 661330



Description

**Land at Former Chapel House Farm, Barrowford Road, Fence**

Scale  
1 : 5,000

Ref No.  
**P120**

Drawn By  
J.B.

Date  
24th October 2016

Historic Ref  
S255



Planning, Building Control  
& Licensing

Town Hall, Market Street,  
Nelson, Lancashire, BB9 7LG

Tel: 01282 661330